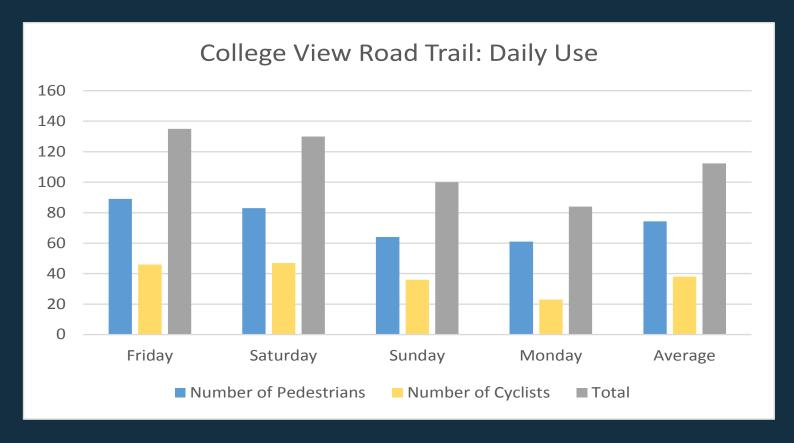
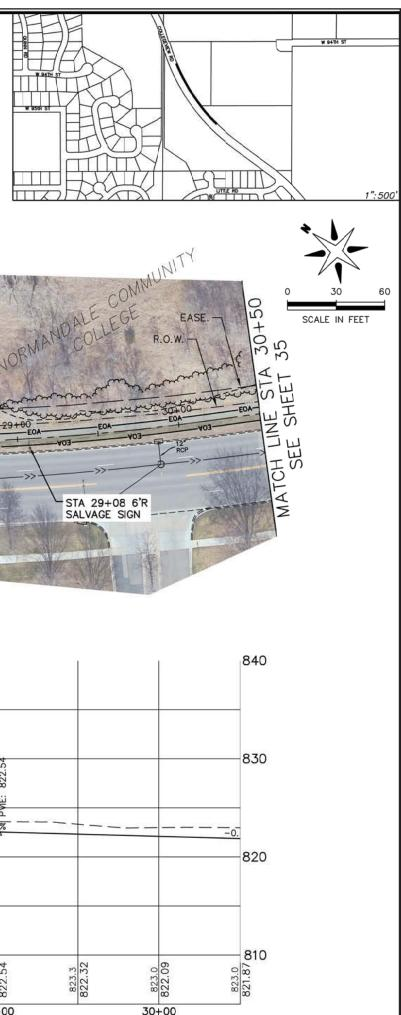


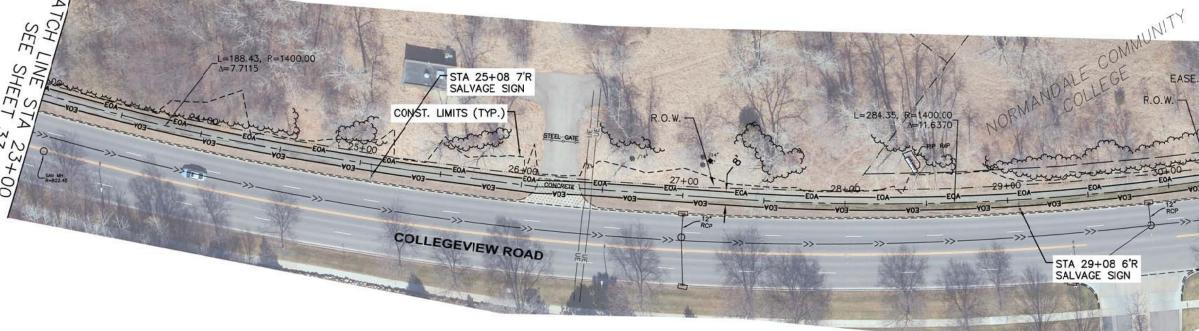


The Collegeview Road trail segment has been included as part the 2017 PMP Trails project due its usage (see below), its relative isolation from residential properties and proximity to Normandale College. The new asphalt trail will begin at the Poplar Bridge Road intersection and end near the western parking lot of Normandale College. The scope of the project will address current dificiences such as failing asphalt, trip hazards and non-compliant trail specifications.



COLLEGEVIEW ROAD FROM STA 23+00 TO STA 30+50





840														
830				HIGH PT STA = 25- HIGH PT ELEV = 8 VPI STA = 25+2 VPI ELEV = 824 CURVE LEN = 60 AD = 1.00-	+25.00 24.15 5.00 .22 .00'	824.05 824.05			<u>27+75.00</u> 823.14		00.00	55		
820		0.50% = =		<u>&</u>	<u>-8.58% A</u>	Зіні Зіла 2.54%-0.45%250%2	}	0.68%	A AIS:	<u>-0.70%</u> - — —	00 00 00 00 00 00 00 00 00 00			
810		FROP &												
822.6	823.10 823.0 823.0	0,023.3 823.5 00+75	823.6 823.85	00 824.10 824.10	824.10 824.0	824.00	823.97 823.8 823.8	1223	823.32 823.44	1000	822.62 823.6 823.6	1.20	1630	822.09

